BURR TRAIL IN GRAND STAIRCASE-ESCALANTE NATIONAL MONUMENT AND GRAND WASH IN CAPITOL REEF NATIONAL PARK

The Burr Trail goes from Boulder to the Notom-Bullfrog Road, which can be followed to Capitol Reef.


Entrance to "Long Canyon Slot" on the Burr Trail:



This is a tall but very short slot, which ends at the impasse in the photo below:



Looking back out of the slot:



View from near the Long Canyon Overlook on the Burr Trail:



View towards the Muley Twist Canyon area:



Looking up the road into upper Muley Twist Canyon, from where the trail register is:



We climbed up on a sandstone rock and got a view of an arch as well as part of the Burr Trail:



Zooming in on Peekaboo Arch:



Looking down the Burr Trail Switchbacks:



The Burr Trail Switchbacks go up the cliff seen in the center of the photo:



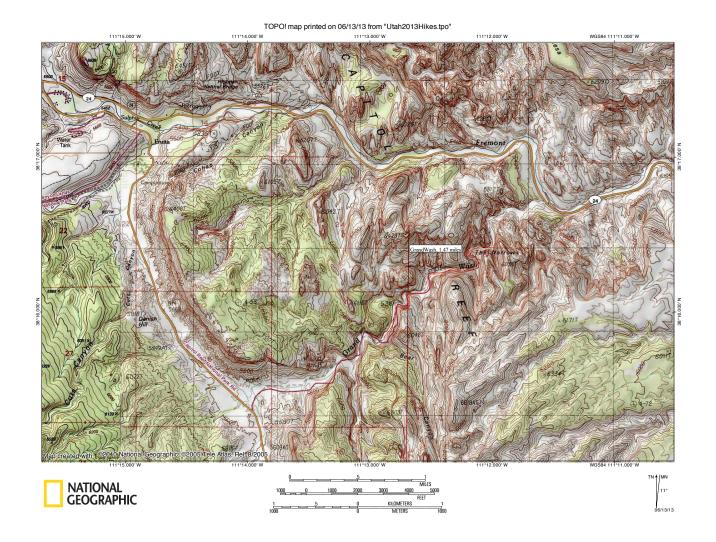
Interesting-looking slot along the Notom-Bullfrog road:



Green fields as we approach Notom:



From here, we headed to Capitol Reef to check out Grand Wash (from the western end). TOPO map of this area:




Nice colors in a narrower stretch of the canyon:



Tall walls in this canyon:



The next four photos show the narrowest section of this canyon:









Typical view in the upper part of this canyon:



Panoramas from two different viewpoints we stopped at on the way back to Boulder:

